Renewing Richmond's Conservation Reserve Fund



- Established by voters 2005
- Last Renewed by voters 2021 (Yes 927; No 358)

A 17-year successful track record at protecting water and air quality, biodiversity, working farms and forests, outdoor recreation, historic resources and education.

- Enables the Town to move quickly to capture prime, time-sensitive funding opportunities.
- Brings in major support from outside funding sources (State, Federal, foundations)

The Question on Town Meeting Day

Article 4. Shall the Town of Richmond vote to approve funding the Conservation Reserve Fund by adding one cent to the municipal tax rate in the 2022-2023 fiscal year? (To be voted by Australian ballot)

Information Sheet

http://www.richmondvt.gov/boards-minutes/conservation-commission/

RICHMOND'S CONSERVATION RESERVE FUND

What is the Conservation Reserve Fund?

Richmond voters established the Fund in 2005 to enable the Town to better participate in important conservation projects. It allows Richmond to quickly work with willing property owners, pgp-pgf[g] and community volunteer groups to protect important local natural, particultural and historic resources.

Since 2005 voters have supported the Fund with a penny on the tax rate (\$10 per \$100,000 of property valuation per year). The Fund is voted upon annually. Last year the vote was 927-358 in favor of renewal. Voting this year is on or before March 1.

How has the CRF been used?

As shown on the reverse, the Fund has supported numerous important conservation projects ranging from Town forests to protecting recreational treasures, working farms and historic preservation.

Why was the Fund created?

In a growing town like ours, conservation opportunities can arise at any time – and just as rapidly disappear, often forever. This can make it hard to plan for or quickly find the significant amounts of money needed today to conserve important and vulnerable resources. Richmond's Fund continues to enable the Conservation Commission, Selectboard and the public to carefully review and still quickly act on key conservation opportunities.

The Fund has also greatly reduced our Town's costs of conservation. Many state, federal and private conservation funders require communities to share in project costs to show that voters support conservation. Voter-financed funds such as ours provide the needed proof, qualifying projects for very significant additional funding. So far, <u>were</u> dollar Richmond taxpayers have invested in conservation has generated \$4.18 in funding from other sources — over \$1.5 million in all.

How are funding decisions made?

Proposals are made to the Conservation Commission. The Selectboard makes the final decisions after considering the Conservation Commission's recommendations. Both bodies deliberate in public sessions. Voters must approve using the Fund for any land acquisitions by the Town over \$20,000.

What does the Fund cost taxpayers?

By adding one cent to the municipal tax rate (1.3%), renewing the Fund would cost taxpayers \$10 for every \$100,000 of a property's assessment. That would generate an estimated \$48,128 for important conservation projects across town.

Does conserving land raise or lower property taxes overall?

An expert on Vermont tax policy, Deborah Brighton, has researched this and shown how conserving land helps keep property taxes in check. She says, "Open space tends to require few public services. More people tend to require more public services, resulting in higher taxes."

Furthermore, nearly all conserved land in Richmond, being privately held, continues generating tax revenues. (The exceptions are the Andrews Community Forest and the Stage Road Community Forest, as they are Town-owned.) To qualify for public funds, landowners usually must quarantee public access to conserved land as warranted for hiking, hunting, fishing, skiping and other activities (one exception being land used for agriculture or livestock grazing).

What kinds of new projects does the Conservation Commission foresee?

Applications include saving Gillett Pond by helping fund a new dam. Other projects may be proposed at any time, as was the case with the Andrews Community Forest.

The Conservation Reserve Fund positions Richmond to consider and act on opportunities fairly, efficiently and in a timely way. It's also Living, dellars-and-cents proof that our community embraces conservation, helping attract and qualify Richmond for major funding from foundations, agencies and other large donors.

Complete project list on reverse. More information:

http://www.richmondvt.gov/boards-minutes/conservation-commission/

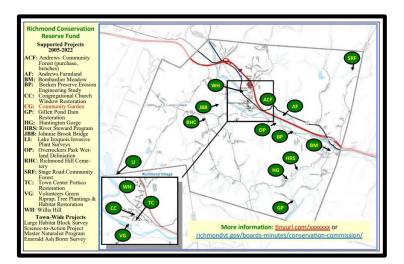
Please Vote on or before March 1. Polls open 7am-7pm at Camels Hump Middle School. Early voting ballots available from Town Clerk.

PROJECTS SUPPORTED BY RICHMOND'S CONSERVATION RESERVE FUND

	710[22		23311,0331		Generated
3000	Bomburdier Meadow	Rich Land Trust	10-acre bayfield on Cochran Rd., with wooded banks on the Huntington and Winooski River	\$51,500	\$77,000 (VHCB)
n	Large Habitat Block Study	Rich Cors. Commission	Mapped large blocks of uplands wildlife habitat and connectivity among them	\$2,400	2
0	Town Center Portico Renovation	Town of Rich.	Roof and other structural renains	\$35,265	\$65,035
2010	Richmond Hill Cemetery	Town of Rich.	10-foot deeded gath to historic cemetery	\$2,500	
2012	Andrews Familiard	vs Farmhard Vt. Land Trust 187 acres of grame spracultural soils along the Winooski River		\$10,000	\$197,500
2013	Science-to-Action Project	Rich, Planning and Conservation Commissions	Identify public conservation pracrities, and incentory/confirm key habital locations to improve planning & zoning gracesses		\$88,525 (includes in kind service donations)
7	Window restoration at Congregational. Church	Rich Cong. Church	Protect 100-year old thinsel glass windows	\$6,564	\$12,423
2014	Willis Hill	Rich Land Trust	20 acres on Rt. 2 at west of village, backing up to elementary and middle schools	\$64,000	\$122,500
- 3	Andrews Community Forest	Vermont Land Trust	428 series of rich wildlife habitat and educational resources, within one of Vermont's key forest blocks.	\$75,000	\$735,000
2018	Huntington Gorge	Rich Land Trust, Vermont River Convents	3.7 acres, dramatic 40-door rocky gorge, popular swimming holes, site of early 20 th -cent. Indirectecting station	\$10,000	\$55,000
	Johnnie Brook Bridge	Rich Trads Committee	Repair of a key link for hikes and bikes using the Cross Vt. Trail	\$1,000	\$400
	Lake Iroquois Plant Survey	Lake Iroquois Association	lavasive plant inventory	\$2,000	
2010	Richmond Master Naturalist Program	UVM Extension	Support citizen-scientist training to inventory and monitor health of important habitat and other resources	\$4,000	-
8	Volunteers Green Ros Rose	Town of Rich:	Protect band shell, fields from bank crosson	\$20,000	\$117,200
	Andrews Forest Trula	Town of Rich.	Improve trail system, protect sensitive habitat	\$3,000	\$1,500
9	Huntington Gorge River Steward	Rich Land Trust, Vt. River Conservancy	Fund part-time steward to educate Gorge visitors on sufery, alexandiding and site history	\$1,500	\$5,000
1020	Volunteers Green Tree Planting	Town of Rich.	Mitigate beaver damage to riverbank trees	\$200	
	Stage Rd. Town Forest	Rich Land Trust	Conserve neh forest within the Chit, County Uplands Conservation Project	\$3,500	
	Johnnie Brook Bridge	Town of Rich.	Repair flood-damage on Cross Vt. Trail	58,400	e
- 1	Emenal Ash Borer Control	Town of Rich.	Phase 1 of project to marking impending ash free losses	\$20,000	\$15,000
	Andrews Forest Trails and Benches	Eagle Scouts	Build benches using timber logged on-site; expand trails below power lines	\$500	2000 C
	Volunteers Green Hubitat Restoration	Town of Rich:		\$15,000	\$35,000
300	Vol. Green Tree Plantings	Town of Rich.	Widen weed buffer between river and fields	* a.s. 15	\$500
2	Community Garden	Town of Rich.	Establish garden on donated land	\$2,000	200
	Cocasologo Permitting	Town of Rich.	Delineate wetlands for state permit	\$2,500	12
	Becken Engineering Survey	Rich Land Trust	Assess erosion threat to Cochrin Rd. and costs for interoving earling facilities.	\$2,500	June
-8	Lake Iroqueis Plant Survey (2021)	L.I. Association	linusive plant inventory		\$3,200
- 77	7			\$359,392	\$1,502,533

More information: http://www.richmondvt.gov/boards-minutes/conservation-commission/

Please Vote on or before March 2.



CRF Funded Projects

Richmond Conservation Reserve Fund Supported Projects 2005-2022 ACF: Andrews Community Forest (purchase, benches) AF: Andrews Farmland BM: Bombardier Meadow BP: Beeken Preserve Erosion Engineering Study CC: Congregational Church Window Restoration CG: Community Garden GP: Gillett Pond Dam Restoration HG: Huntington Gorge HRS: River Steward Program JBB: Johnnie Brook Bridge LI: Lake Iroquois Invasive Plant Surveys OP: Overrockers Park Wetland Deliniation RHC: Richmond Hill Ceme-SRF: Stage Road Community Forest TC: Town Center Portico Restoration VG: Volunteers Green Riprap, Tree Plantings & Habitat Restoration WH: Willis Hill Town-Wide Projects Large Habitat Block Survey More information: tinyurl.com/xxxxxxx or Science-to-Action Project

Master Naturalist Program

Emerald Ash Borer Survey

Recent Projects

- Emerald Ash Borer Control
- Andrews Forest Trails
- Volunteers green Plantings
- Community Garden
- Overrockers Permitting
- Beeken Engineering Survey
- Lake Iroquois Plant Survey
- For 2022: Gillett Pond Dam

richmondvt.gov/boards-minutes/conservation-commission/



The CRF Advances Town Plan Priorities

- "Protect priority natural areas in order to maintain the health and function of those areas and their ecosystem services."
- "Preserve healthy and resilient working lands, agricultural soils."
- "Maintain Richmond's rural character and scenic beauty."
- "Utilize best management practices for Richmond-owned, publicly accessible natural and recreational areas."
- "Utilize the conservation reserve fund to protect important natural resources and public access to them where appropriate"

http://www.richmondvt.gov/wp-

content/uploads/2014/03/Conservation-Reserve-Fund-Policy-2005.pdf

Funding

- Financed by 1 cent on the tax rate.
- FY 2023 yield: \$48,128.
- Taxpayer cost \$10 for every \$100,000 of assessed value.

400% Return on Taxpayer Funding

To date:

CRF grants: \$ 359,392

Matching grants won: \$1,502,533

■ Total value of projects: \$1,861,925

LEVERAGE: \$1 CRF brought in \$4.18

Information Sheet

http://www.richmondvt.gov/boards-minutes/conservation-commission/

RICHMOND'S CONSERVATION RESERVE FUND

What is the Conservation Reserve Fund?

Richmond voters established the Fund in 2005 to enable the Town to better participate in important conservation projects. It allows Richmond to quickly work with willing property owners, pgp-pgf[g] and community volunteer groups to protect important local natural, particultural and historic resources.

Since 2005 voters have supported the Fund with a penny on the tax rate (\$10 per \$100,000 of property valuation per year). The Fund is voted upon annually. Last year the vote was 927-358 in favor of renewal. Voting this year is on or before March 1.

How has the CRF been used?

As shown on the reverse, the Fund has supported numerous important conservation projects ranging from Town forests to protecting recreational treasures, working farms and historic preservation.

Why was the Fund created?

In a growing town like ours, conservation opportunities can arise at any time – and just as rapidly disappear, often forever. This can make it hard to plan for or quickly find the significant amounts of money needed today to conserve important and vulnerable resources. Richmond's Fund continues to enable the Conservation Commission, Selectboard and the public to carefully review and still quickly act on key conservation opportunities.

The Fund has also greatly reduced our Town's costs of conservation. Many state, federal and private conservation funders require communities to share in project costs to show that voters support conservation. Voter-financed funds such as ours provide the needed proof, qualifying projects for very significant additional funding. So far, <u>were</u> dollar Richmond taxpayers have invested in conservation has generated \$4.18 in funding from other sources — over \$1.5 million in all.

How are funding decisions made?

Proposals are made to the Conservation Commission. The Selectboard makes the final decisions after considering the Conservation Commission's recommendations. Both bodies deliberate in public sessions. Voters must approve using the Fund for any land acquisitions by the Town over \$20,000.

What does the Fund cost taxpayers?

By adding one cent to the municipal tax rate (1.3%), renewing the Fund would cost taxpayers \$10 for every \$100,000 of a property's assessment. That would generate an estimated \$48,128 for important conservation projects across town.

Does conserving land raise or lower property taxes overall?

An expert on Vermont tax policy, Deborah Brighton, has researched this and shown how conserving land helps keep property taxes in check. She says, "Open space tends to require few public services. More people tend to require more public services, resulting in higher taxes."

Furthermore, nearly all conserved land in Richmond, being privately held, continues generating tax revenues. (The exceptions are the Andrews Community Forest and the Stage Road Community Forest, as they are Town-owned.) To qualify for public funds, landowners usually must quarantee public access to conserved land as warranted for hiking, hunting, fishing, skiping and other activities (one exception being land used for agriculture or livestock grazing).

What kinds of new projects does the Conservation Commission foresee?

Applications include saving Gillett Pond by helping fund a new dam. Other projects may be proposed at any time, as was the case with the Andrews Community Forest.

The Conservation Reserve Fund positions Richmond to consider and act on opportunities fairly, efficiently and in a timely way. It's also Living, dellars-and-cents proof that our community embraces conservation, helping attract and qualify Richmond for major funding from foundations, agencies and other large donors.

Complete project list on reverse. More information:

http://www.richmondvt.gov/boards-minutes/conservation-commission/


Please Vote on or before March 1. Polls open 7am-7pm at Camels Hump Middle School. Early voting ballots available from Town Clerk.

PROJECTS SUPPORTED BY RICHMOND'S CONSERVATION RESERVE FUND

	710[22		23311,0331		Generated
3000	Bomburdier Meadow	Rich Land Trust	10-acre bayfield on Cochran Rd., with wooded banks on the Huntington and Winooski River	\$51,500	\$77,000 (VHCB)
n	Large Habitat Block Study	Rich Cors. Commission	Mapped large blocks of uplands wildlife habitat and connectivity among them	\$2,400	2
0	Town Center Portico Renovation	Town of Rich.	Roof and other structural renains	\$35,265	\$65,035
2010	Richmond Hill Cemetery	Town of Rich.	10-foot deeded gath to historic cemetery	\$2,500	
2012	Andrews Familiard	vs Farmhard Vt. Land Trust 187 acres of grame spracultural soils along the Winooski River		\$10,000	\$197,500
2013	Science-to-Action Project	Rich, Planning and Conservation Commissions	Identify public conservation pracrities, and incentory/confirm key habital locations to improve planning & zoning gracesses		\$88,525 (includes in kind service donations)
7	Window restoration at Congregational. Church	Rich Cong. Church	Protect 100-year old thinsel glass windows	\$6,564	\$12,423
2014	Willis Hill	Rich Land Trust	20 acres on Rt. 2 at west of village, backing up to elementary and middle schools	\$64,000	\$122,500
- 3	Andrews Community Forest	Vermont Land Trust	428 series of rich wildlife habitat and educational resources, within one of Vermont's key forest blocks.	\$75,000	\$735,000
2018	Huntington Gorge	Rich Land Trust, Vermont River Convents	3.7 acres, dramatic 40-door rocky gorge, popular swimming holes, site of early 20 th -cent. Indirectecting station	\$10,000	\$55,000
	Johnnie Brook Bridge	Rich Trads Committee	Repair of a key link for hikes and bikes using the Cross Vt. Trail	\$1,000	\$400
	Lake Iroquois Plant Survey	Lake Iroquois Association	lavasive plant inventory	\$2,000	
2010	Richmond Master Naturalist Program	UVM Extension	Support citizen-scientist training to inventory and monitor health of important habitat and other resources	\$4,000	-
8	Volunteers Green Ros Rose	Town of Rich:	Protect band shell, fields from bank crosson	\$20,000	\$117,200
	Andrews Forest Trula	Town of Rich.	Improve trail system, protect sensitive habitat	\$3,000	\$1,500
9	Huntington Gorge River Steward	Rich Land Trust, Vt. River Conservancy	Fund part-time steward to educate Gorge visitors on sufery, alexandiding and site history	\$1,500	\$5,000
1020	Volunteers Green Tree Planting	Town of Rich.	Mitigate beaver damage to riverbank trees	\$200	
	Stage Rd. Town Forest	Rich Land Trust	Conserve neh forest within the Chit, County Uplands Conservation Project	\$3,500	
	Johnnie Brook Bridge	Town of Rich.	Repair flood-damage on Cross Vt. Trail	58,400	e
- 1	Emenal Ash Borer Control	Town of Rich.	Phase 1 of project to marking impending ash free losses	\$20,000	\$15,000
	Andrews Forest Trails and Benches	Eagle Scouts	Build benches using timber logged on-site; expand trails below power lines	\$500	2000 C
	Volunteers Green Hubitat Restoration	Town of Rich:		\$15,000	\$35,000
300	Vol. Green Tree Plantings	Town of Rich.	Widen weed buffer between river and fields	* a.s. 15	\$500
2	Community Garden	Town of Rich.	Establish garden on donated land	\$2,000	200
	Cocasologo Permitting	Town of Rich.	Delineate wetlands for state permit	\$2,500	12
	Becken Engineering Survey	Rich Land Trust	Assess erosion threat to Cochrin Rd. and costs for interoving earling facilities.	\$2,500	June
-8	Lake Iroqueis Plant Survey (2021)	L.I. Association	linusive plant inventory		\$3,200
- 77	7			\$359,392	\$1,502,533

More information: http://www.richmondvt.gov/boards-minutes/conservation-commission/

Please Vote on or before March 2.



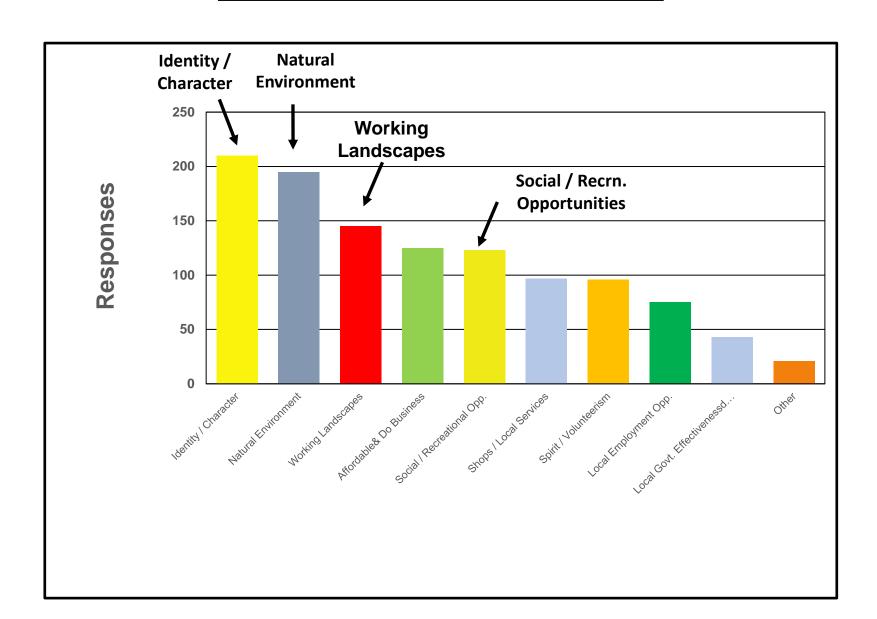
The Question on Town Meeting Day

Article 4. Shall the Town of Richmond vote to approve funding the Conservation Reserve Fund by adding one cent to the municipal tax rate in the 2022-2023 fiscal year? (To be voted by Australian ballot)

Questions / Comments?

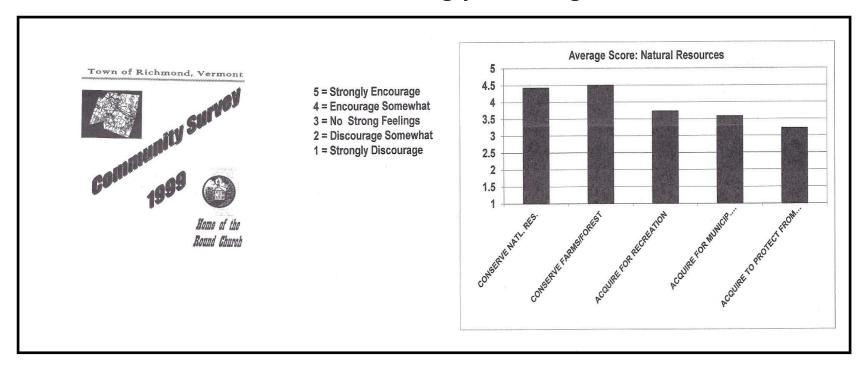
Judy Rosovsky, RCC Chair: email address

Longstanding Residents' Vision for Richmond's Future



1999 Resident Survey

Scale 1 to 5; 5 = Strongly Encourage




Left to Right:

- Conserve Natural Resources
- Conserve Farms / Forest
- Acquire for recreation
- Acquire for Municipal needs
- Acquire to protect from development

But What About Taxes?

The Evidence:

- Towns with more conserved acreage have lower property taxes.
- Conserved properties demand fewer municipal services.



Conserve Lands in Richmond

