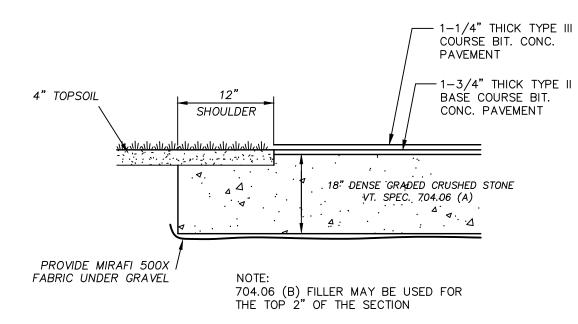
GENERAL CONSTRUCTION NOTES

- 1. ALL WORK AND MATERIALS SHALL BE APPROVED BY AND IN ACCORDANCE WITH THE LATEST VERMONT AGENCY OF TRANSPORTATION STANDARD SPECIFICATIONS FOR CONSTRUCTION, THE MANUAL ON UNIFORM TRAFFIC CONTROL DEVICES. THE TOWN OF ESSEX REQUIREMENTS, THE WRITTEN TECHNICAL SPECIFICATIONS, AND THESE PLANS.
- THE CONTRACTOR SHALL CONTACT ALL UTILITIES BEFORE EXCAVATION TO VERIFY THE LOCATION OF ANY UNDERGROUND LINES. THE CONTRACTOR SHALL NOTIFY "DIGSAFE" AT 1-800-225-4977 PRIOR TO ANY EXCAVATION.
- 3. UTILITIES INFORMATION SHOWN HEREON WERE OBTAINED FROM BEST AVAILABLE SOURCES AND MAY OR MAY NOT BE EITHER ACCURATE OR COMPLETE. THE CONTRACTOR SHALL VERIFY THE EXACT LOCATION OF EXISTING UTILITIES AND SHALL BE RESPONSIBLE FOR ANY DAMAGE TO ANY UTILITY, PUBLIC OR PRIVATE, SHOWN OR NOT SHOWN HEREON. THE CONTRACTOR SHALL CONNECT OR RECONNECT ALL UTILITIES TO THE NEAREST SOURCE THROUGH COORDINATION WITH UTILITY OWNER.
- THE CONTRACTOR SHALL BE RESPONSIBLE FOR DEMOLITION AND REMOVAL OF ALL EXISTING VEGETATION, PAVEMENT AND STRUCTURES NECESSARY TO CONSTRUCT THIS PROJECT UNLESS OTHERWISE NOTED ON THESE PLANS. THE CONTRACTOR SHALL REMOVE ALL EXCESS MATERIAL, DEBRIS AND TRASH FROM THE SITE UPON COMPLETION OF CONSTRUCTION, UNLESS OTHERWISE DIRECTED BY THE ENGINEER.
- THE CONTRACTOR SHALL BE RESPONSIBLE AT HIS OWN EXPENSE FOR ENSURING THAT THE DUST CREATED AS A RESULT OF CONSTRUCTION DOES NOT CREATE A NUISANCE OR A SAFETY HAZARD. WHERE AND WHEN DEEMED NECESSARY BY THE ENGINEER, THE CONTRACTOR SHALL BE REQUIRED TO WET SECTIONS OF THE CONSTRUCTION AREA WITH WATER, APPLY CALCIUM CHLORIDE OR SWEEP ASPHALT ROADS WITH A POWER BROOM AS DUST CONTROL.
- 6. ANY SURFACES, LINES, OR STRUCTURES WHICH HAVE BEEN DAMAGED BY THE CONTRACTOR'S OPERATIONS SHALL BE RESTORED TO THE CONDITION AT LEAST EQUAL TO THAT IN WHICH THEY WERE FOUND IMMEDIATELY PRIOR TO THE BEGINNING OF OPERATIONS. THE DESIGN ON THESE PLANS SHALL BE INSPECTED BY O'LEARY-BURKE CIVIL ASSOCIATES, PLC. OF ESSEX JUNCTION, VERMONT, TO ENSURE COMPLIANCE WITH THE APPROVED PLANS AND
- REQUIREMENTS. O'LEARY-BURKE WAIVES ANY AND ALL RESPONSIBILITY AND LIABILITY FOR PROBLEMS THAT MAY ARISE FROM THE FAILURE OF THE CONTRACTOR TO FOLLOW THESE PLANS SPECIFICATIONS AND THE DESIGN INTENT THAT THE PLANS CONVEY, AND FROM FAILURE TO HAVE BEEN NOTIFIED TO INSPECT THE WORKS AND TESTS IN PROGRESS.
- FOR ANY WORK WITHIN THE HIGHWAY RIGHT-OF-WAY A MINIMUM OF ONE-WAY TRAFFIC SHALL BE MAINTAINED AT ALL TIMES. CONTINUOUS TWO-WAY RAFFIC WILL BE REQUIRED AT NIGHT, DURING PEAK-HOURS, AND WHENEVER POSSIBLE DURING ACTUAL CONSTRUCTION ACTIVITIES. UNIFORMED TRAFFIC CONTROL OFFICERS SHALL DIRECT TRAFFIC DURING PEAK HOURS WHEN THERE IS ONE-WAY TRAFFIC OR WHEN DEEMED NECESSARY BY THE TOWN OR STATE. TEMPORARY CONSTRUCTION SIGNS AND TRAFFIC CONTROL SIGNS SHALL BE ERECTED BY THE CONTRACTOR IN ACCORDANCE WITH STATE AND TOWN STANDARDS
- 9. TO ASSURE COMPLIANCE WITH THE PLAN(S), THE CONTRACTOR SHALL NOTIFY THE TOWN ENGINEER AND THE CONSULTING ENGINEER 48 HOURS IN ADVANCE OF STARTING ANY WORK, CUTTING THE PAVEMENT, BEGINNING THE INSTALLATION OF ANY UTILITIES, BRINGING IN ANY NEW GRAVEL FOR THE NEW BASE, DURING THE FINAL INFORMATION OF ANY UTILITIES, BRINGING IN ANY NEW GRAVEL FOR THE NEW BASE, PAVING AND FINAL INSPECTION.
- 10. THE HORIZONTAL AND VERTICAL SEPARATION FOR SEWER AND WATER LINES SHALL BE INSTALLED IN ACCORDANCE WITH THE LATEST EDITION OF THE "TEN STATE STANDARDS - RECOMMENDED STANDARDS FOR WATER."
- 11. TOPSOIL SHALL BE STOCKPILED, SEEDED, AND MULCHED UNTIL REUSED. HAY BALES SHALL BE PLACED AND STAKED CONTINUOUSLY AROUND THE BOTTOM OF THE TOPSOIL PILES.
- 12. HEALTHY EXISTING TREES AS SHOWN ON THE SITE PLAN TO BE SAVED SHALL BE PROTECTED BY THE CONTRACTOR.
- 13. OPEN CUT AREAS SHALL BE MULCHED OUTSIDE OF ACTUAL WORK AREAS, AND HAY BALES SHALL BE EMPLOYED TO CONFINE SHEET WASH AND RUNOFF TO THE IMMEDIATE OPEN AREA AS ORDERED BY THE ENGINEER.
- 14. AT COMPLETION OF GRADING, SLOPES, DITCHES, AND ALL DISTURBED AREAS SHALL BE SMOOTH AND FREE OF POCKETS WITH SUFFICIENT SLOPE TO ENSURE DRAINAGE.
- 15. ALL FILL SHALL BE PLACED IN 6 INCH LIFTS AND THOROUGHLY COMPACTED TO 95% OF MAXIMUM DENSITY AT OPTIMUM MOISTURE CONTENT AS DETERMINED BY ASTM D698 STANDARD
- PROCTOR, UNLESS OTHERWISE SPECIFIED. 16. THE CONTRACTOR SHALL INSTALL EROSION CONTROL DEVICES AS NEEDED TO PREVENT SEDIMENTATION. THE HAYBALE DAMS, SILT FENCES, DITCHES, AND OTHER EROSION CONTROL DEVICES, SHALL BE MAINTAINED AND REPAIRED BY THE CONTRACTOR AFTER EVERY RAINFALL OF 1/2 INCH OR MORE UNTIL ALL DISTURBED AREAS HAVE BEEN GRASSED AND APPROVED BY THE ENGINEER. THE MAINTENANCE OF THE EROSION CONTROL DEVICES WILL INCLUDE REMOVAL OF ANY ACCUMULATED SEDIMENTATION.

STUMP DISPOSAL SPECIFICATIONS

ALL SUITABLE TREES THAT MUST BE CUT WILL BE USED AS FUELWOOD OR TIMBER .. THE STUMPS, BRUSH, AND EXCESS UNSUITABLE EARTH WILL BE DISPOSED OF AT THE LOCATION DESIGNATED BY THE ENGINEER AS STUMP DISPOSAL AREA WELL ABOVE THE SEASONAL HIGH GROUNDWATER OR HAULED OFF-SITE TO A STATE-APPROVED LANDFILL. IF ON-SITE STUMP DISPOSAL IS IMPLEMENTED, THE FOLLOWING GUIDELINES SHALL BE MET:

- WHENEVER POSSIBLE, STUMP DISPOSAL SITES SHOULD BE LOCATED ON NEARLY LEVEL 1. TO MODERATELY SLOPING LANDS (SLOPES LESS THAN 12%).
- DISPOSAL SITES WILL NOT BE LOCATED IN OR WITHIN 100 FEET OF FLOWING WATERCOURSES OR STREAMS OR IN ACTIVELY ERODING GULLIES.
- DISPOSAL SITES SHALL NOT BE LOCATED IN FLOODED OR FLOOD-PRONE LANDS, MARSHES, OR OTHER AQUIFER RECHARGE AREAS.
- STUMPS WILL BE PLACED ON THE SITE IN A SINGLE LIFT PRIOR TO BACKFILLING. WHEN ADDITIONAL STUMPS ARE TO BE DEPOSITED ON THE SAME SITE, EACH SUCCESSIVE LAYER OR LIFT OF STUMPS WILL BE BACKFILLED.
- STUMPS DEPOSITED IN DRAINAGEWAYS OR DEPRESSIONS SHALL BE BACKFILLED AND 5. BERMED SO AS TO DIVERT OVERLAND FLOWS FROM THE DISPOSAL AREA.
- A MINIMUM OF TWO FEET (2') OF OVERBURDEN WILL BE PLACED OVER ALL DISPOSAL SITES.
- THE TWO FEET OF OVERBURDEN WILL BE COVERED WITH A MINIMUM OF FOUR INCHES 7. (4") OF TOPSOIL, GRADED, SEEDED, AND MULCHED IN ACCORDANCE WITH THE SPECIFICATIONS.



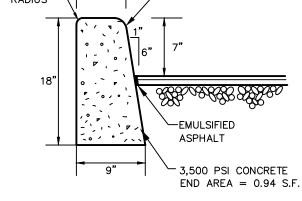
PARKING AREA CROSS-SECTION

NTS


NOTES:

- 1) CURBING SHALL BE CONSTRUCTED IN 10' SECTIONS WITH 1/8" JOINT BETWEEN SECTIONS.
- 2) CURBING EXPANSION JOINTS SHALL BE CONSTRUCTED EVERY 20' AND SHALL BE CONSTRUCTED OF MATERIAL CONFORMING TO AASHTO DESIGNATION M-153 (1/2" SPONGE RUBBER OR CORK.)
- 3) ALL EXPOSED SURFACES TO RECEIVE 2 COATS OF AN ANTI-SPALLING COMPOUND.

-1/2" RADIUS 1/4" RADIUS







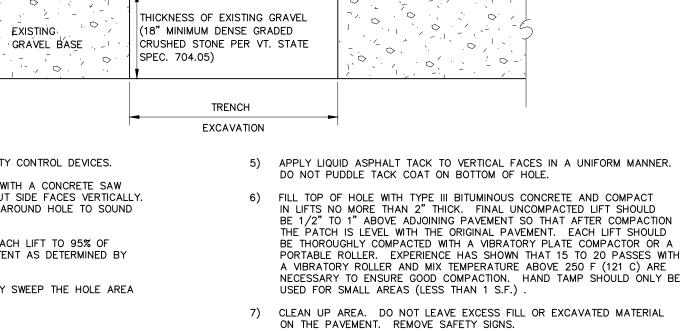
- 1) SET UP AND MAINTAIN SIGNS AND OTHER SAFETY CONTROL DEVICES. 2) RESHAPE HOLE AND PATCH AREA BY CUTTING WITH A CONCRETE SAW INTO SQUARE OR RECTANGULAR SHAPE AND CUT SIDE FACES VERTICALLY.
- RESHAPE DOWNWARD TO SOLID MATERIAL AND AROUND HOLE TO SOUND PAVEMENT. 3) BACKFILL TRENCH IN 6" LIFTS AND COMPACT EACH LIFT TO 95% OF MAXIMUM DENSITY OF OPTIMUM MOISTURE CONTENT AS DETERMINED BY
- ASTM D698 STANDARD PROCTOR. 4) REMOVE ALL LOOSE MATERIAL AND THOROUGHLY SWEEP THE HOLE AREA

CLEAN OF MUD AND STANDING WATER.



REPLACEMENT OF EXISTING BITUMINOUS PAVEMENT

NTS



1/16"

TOLERANCES

SMOOTH CUT EXISTING BITUMINOUS

PAVEMENT PRIOR TO PAVING

OR MATCH EXISTING, WHICHEVER IS

NEW BIT. CONC.

2.5" TYPE II BASE

1.5" TYPE III TOP

GREATER

1'-0"

MIN.

INTERVALS NOT EXCEEDING TWENTY FEET. CONCRETE SIDEWALK DETAIL

EXISTING

ON ONE OR


BOTH SIDES

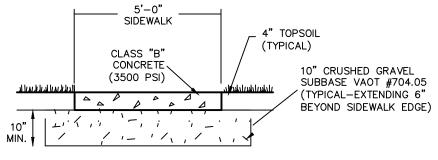
BITUMINOUS PAVING

- CROSSINGS. 4. CONCRETE SIDEWALK SHALL BE SCORED TO A DEPTH OF ONE INCH EVERY FIVE FEET AND SHALL HAVE HALF INCH TRANSVERSE EXPANSION JOINTS AT
- AFTER CURING PERIOD. 3. CONCRETE SIDEWALK THICKNESS 5" TYPICAL, AND 8" AT DRIVEWAY AND ROAD
- PSI). 2. ALL EXPOSED SURFACES TO RECEIVE 2 COATS OF AN ANTI-SPALLING COMPOUND
- 1. CONCRETE SIDEWALK TO BE CONSTRUCTED WITH CLASS "B" CONCRETE (3500

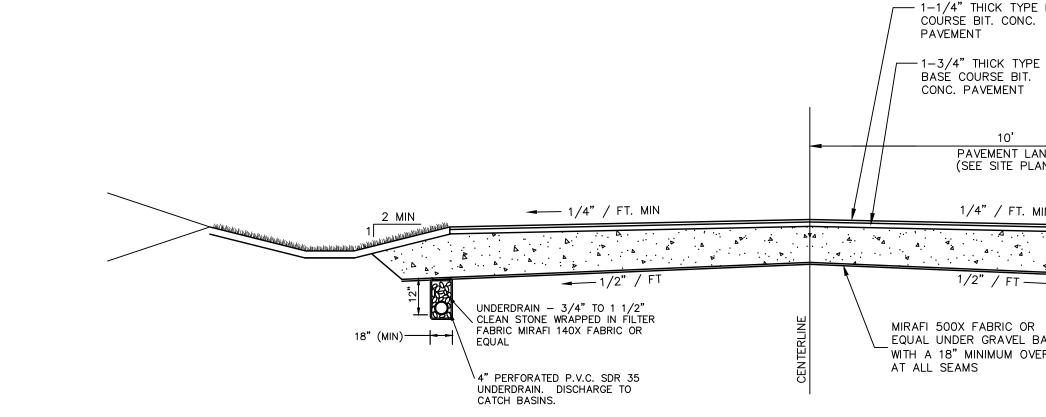








TYPICAL PRIVATE ROADWAY NTS



PE III C.	
'РЕ II Г.	
LANE PLAN)	TYPICAL ON BOTH SIDES THE CUT OR FILL SHALL NOT BE STEEPER THAN 2 ON 1 EXTENDED ON TO LOT TO MEET ORIGINAL GROUND WITH 4" OF COMPACTED TOPSOIL AND DENSE GRASS COVER (URBAN MIX)
MIN —	Multime 2' 2 MIN 2' 2 MIN
	4" OF TOPSOIL SEED & MULCH
DR . BASE DVERLAP	18" THICK DENSE GRADED CRUSHED STONE STATE SPEC #704.06 (A)
	NOTE: 704.06 (B) FILLER MAY BE USED FOR THE TOP 2" OF THE SECTION

DATE		REVISION		
N W. CURR	SURVEY OBCA		Richmond Market	DATE 3-18-21
	DESIGN BWC —		JOB # 2019-03	
⁶ No. ⁷ → ⁷ → ¹	DRAWN BWC	O'LEARY-BURKE	Richmond Vermont	FILE S13
	CHECKED PJO	CIVIL ASSOCIATES, PLC		PLAN SHEET #
	SCALE	13 CORPORATE DRIVE ESSEX JCT., VT PHONE: 878-9990 FAX: 878-9989	Roadway Details	8
			rieddindy Deidne	0